Multi-Use Trail System

Tahoe City Public Utility District Multi-Use Trail System Annual Survey and User Counts Summary Report 2019



Prepared by: **Stacie Lyans Tahoe City Public Utility District** 530.580.6057 slyans@tcpud.org



Parks & Recreation

TABLE OF CONTENTS

Introduction	1
Survey Methodology and Location	1-2
Highlighted Findings for the Multi-Use Trail System	2
Multi-Use Trail Improvements	2
2019 Highlighted Findings for the Multi-Use Trail System	3
2019 Highlighted Trail Survey Comments	3
Truckee River Multi-Use Trail Survey Results	4
North Lake Blvd. Multi-Use Trail Survey Results	4
64 Acres Multi-Use Trail Survey Results	4
West Shore Multi-Use Trail Survey Results	4
Exhibits:	
Exhibit A: Trail Network User Counts Results	5-7
Exhibit B: Trail Network Survey Results	8-12
Exhibit C: Example Survey	13-14
Exhibit D: TCPUD Multi-Use Trail System Map	15
Exhibit E: TCPUD Multi-Use Trail Code of Conduct	16

Introduction

The Tahoe City Public Utility District (TCPUD) has conducted user counts and intercept surveys (Trail Survey) on its Multi-Use Trail System since 2005. The user counts and surveys are conducted during the same time of August each year, the first Wednesday and Thursday of the month in order to provide consistent and comparable data year over year. This report represents a summary of the information gathered from the user counts and surveys conducted August 7 and August 8, 2019, and also highlights a comparison of 2019 survey results to those conducted in recent years. A total of 301 participants responded to the 2019 Trail Survey and all findings and graphical representations are derived from these results. Additionally, a total of 4,098 trail users were counted over the two day period.

The purpose of the 17-question Trail Survey is to document trail usage, the volume of trail usage, and user characteristics. Additionally, the survey provides the TCPUD with an analysis of:

- trail users' opinions with regards to trail conditions, maintenance and signage;
- improvements desired by trail users, as well as concerns and general feedback;
- the importance of the trail system to the community and visitors;
- support for future funding opportunities to finance new trails, trail connections, and trail improvements; and
- the impact of each new trail project to the community and funding partners

Two new questions were added to the 2019 Trail Survey to address current user characteristics. The additional questions included the following:

- 1. Are you using an electric-assisted bicycle today?
- 2. Have you, or would you, consider using the trail system in the winter?

The addition of question #1 was included to capture the increasing popularity of electric-assisted bicycles (E-bikes) and to provide trail users with rules and codes of conduct regarding allowable uses of Class 1 and 2 E-bikes on the trail system. Question #2 was included to gauge the current and future interest of winter use and access. This information helps the TCPUD plan for increases or decreases in winter snow removal operations within the trail system.

Survey Methodology and Locations

User counts and surveys were conducted by a team of TCPUD staff, partner agencies, and community volunteers at four locations along different trail segments within the TCPUD Multi-Use Trail System (Figure 1). User counts were recorded in 15 minute intervals within a 12-hour period. User counts and surveys were taken on two consecutive days, and at different times of day, to record as many types of users as possible.

The intercept survey locations include:

- 1. Truckee River Trail, just south of River Ranch
- 2. North Lake Blvd., immediately north of the Lighthouse Center adjacent to Hwy 89
- 3. 64 Acres Park, just south of the Tahoe City Wye at the Transit Center
- 4. West Shore Trail, corner of Cherry St. and Hwy 89



Figure 1: 2019 TCPUD Multi-Use Trail Survey Locations

Multi-Use Trail Improvement Projects

One of the primary goals of the on-going Trail Survey is to ensure the TCPUD adequately addresses and responds to improvement opportunities that further the public's enjoyment of the trail system. Over the past several years, three significant trail improvement projects were completed, providing new trail segments and trail rehabilitation to existing trail segments within the trail system. In 2016, the Homewood Bike Trail project was opened to the public. This 1-mile trail segment was important to construct as it created a safe trail alignment along the west shore through Homewood, CA. The Meeks Bay Trail project was completed in 2018 and provides a new .7-mile trail segment connecting Sugar Pine Point State Park southward to Meeks Bay Resort along Hwy 89. With these two new completed trail segments, a continuous multi-use trail system now exists between Squaw Valley and Meeks Bay following the popular Truckee River on the north shore down along Lake Tahoe's west shore. Also in 2018, the TCPUD celebrated the grand re-opening of the newly rehabilitated Truckee River Trail. Originally constructed in 1980, the Truckee River Trail experienced deterioration as a result of age, wear, and natural weathering. In total, approximately 4 miles of trail was reconstructed to address this deterioration as well as improving erosion control and drainage features. Additionally, two projects completed in 2019 serve the users directly by adding bike repair stations and wayfinding signage throughout the trail system. The TCPUD partnered with the North Tahoe Public Utility District to install 8 bicycle repair stations throughout each agency's trail networks. Each station is equipped with a selection of secured tools, a stand, and a pump to aid users with routine and minor repairs. The TCPUD installed 29 new wayfinding signs within the trail system. The updated signs include new trail segments, bike repair station locations, and new code of conduct rules. These five completed projects were the result of many years of planning, public outreach, and funding coordination with multiple partners.

2019 Highlighted Findings for the Multi-Use Trail System

- Nearly all respondents (91%) claim the trails play a significant positive role in their enjoyment of North Lake Tahoe. (Extremely or Very Much)
- ❖ 72% of the respondents were visitors or part time residents. This percentage has been relatively consistent, within 2% since 2014. However, in 2019 the visitor/part-time percentage was reduced by 6% compared to 2018.
- ❖ 68% of the respondents who drove to the trail did so because of safety concerns or because riding or walking on the road is not enjoyable, this number is up 21% from 2018.
- 48% of the respondents would have used a car for their trip had they not been using the trail, representing a 1% increase from 2018 and 13% increase from 2017.
- The ratio of pedestrians to cyclists was 1.4:2, in 2018 that ratio was 1:2, and in 2017 that ratio was 1:3.
- ❖ 39% of the trail use was for recreation and sightseeing, 32% of use was purely for exercise, 25% of use was transportation to shopping/dining/activities, 5% of use was transportation to work.
- ❖ 49% of all survey respondents were staying or live in Tahoe City or West Shore. (TCPUD service area)
- ❖ 11% of survey respondents reported using Electric "E-bikes" which are allowed on the trails.
- ❖ 76% of survey respondents reported that they have, or would consider, using the trails in the winter.
- ❖ Total trail users counted increased by over 1,000 in 2019. (4,098 in 2019 vs. 3,024 in 2018)
- ❖ Total intercept surveys increased by 34 in 2019. (301 in 2019 vs. 268 in 2018)

2019 Highlighted Trail Survey Comments

(Of the 301 Trail Surveys collected, 150 user comments were recorded.)

- ❖ 41% of comments expressed appreciation for the multi-use trails. (Thank you, Great, Love it)
- ❖ 19% of comments expressed concerns over signage.
 - o Lack of trail signage
 - Inconsistent and/or confusing messaging (biking, walking, passing)
- ❖ 14% of comments requested more trails to be built.
 - o A number of comments requested to continue the trail connection around Lake Tahoe.
- ❖ 10% of comments requested better highway crossings.
 - o A number of comments identified safety concerns at the West Shore / Sequoia Trail crossing.
- ❖ 9% of comments requested continued repairs needed on trails, including:
 - o Dollar Hill to Tahoe City Trail section
 - West Shore Trail section
- ❖ A number of comments expressed appreciation of recent TCPUD Multi-Use Trail System improvement projects.
 - o Truckee River Trail Rehabilitation
 - o Meeks Bay Trail Extension
 - o New Bike Repair Stations

Multi-Use Trail Survey Results by Survey Location

Truckee River

User counts were conducted on the Truckee River Multi-Use Trail segment approximately 100 yards south of River Ranch and along Highway 89 between 7am and 1pm on Wednesday, August 7, 2019 and between 1pm and 7pm Thursday, August 8, 2019. Over the course of the 12 hour counting period, 66 surveys were completed (17 less than 2018) and reported 1,799 users, of which 45% were pedestrians and 55% were cyclists. Compared to 2018, the percent of pedestrians increased by 22%. Over the two days, peak usage occurred on Thursday, August 8, between 3:15pm-3:45pm, followed closely by 1:15pm-1:45pm on the same day. This varied as compared to the consistent 12:30pm-1:30pm peak times of previous years. This change might be attributed to warm weather and rafting in session in 2019.

North Lake Blvd.

User counts were conducted on the North Shore Multi-Use Trail segment near the north entrance to Tahoe City, adjacent to the east of Safeway and just behind the bus stop between 7am and 1pm on Wednesday, August 7, 2019 and between 1pm and 7pm Thursday, August 8, 2019. Over the course of the 12 hour counting period, 81 surveys were completed (10 more than 2018) and reported 595 users, of which 42% were pedestrians and 58% were cyclists. Compared to 2018, the percent of cyclists increased 4%. Over the two days, peak usage occurred on Wednesday, August 7, between 8:30am and 9am.

64 Acres

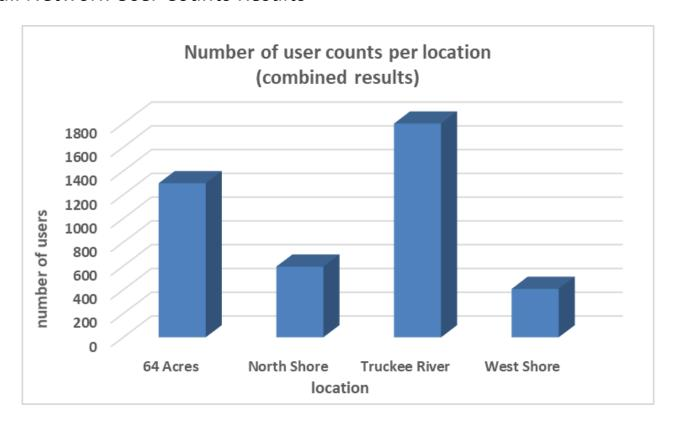
User counts were conducted on the 64 Acres Multi-Use Trail segment just south of the Tahoe City Wye, at 64 Acres between 7am and 1pm on Wednesday, August 7, 2019 and between 1pm and 7pm Thursday, August 8, 2019. Over the course of the 12 hour counting period, 87 surveys were completed (21 more than 2018) and reported 1,296 users, of which 44% were pedestrians and 56% were cyclists. Compared to 2018, the ratio of cyclists to pedestrians remained constant (cyclists increased by 1 percent). Over the two days, peak usage occurred on Wednesday, August 7, between 12:30pm and 1pm.

West Shore

User counts were conducted on the West Shore Multi-Use Trail segment, at the corner of Cherry Street and Highway 89 between 7am and 1pm on Wednesday, August 7, 2019 and between 1pm and 7pm Thursday, August 8, 2019. Over the course of the 12 hour counting period, 67 surveys were completed (20 more than 2018) and reported 408 users, of which 28% were pedestrians and 72% were cyclists. Compared to 2018, the percent of pedestrians increased 4%. Over the two days, peak usage occurred on Wednesday, August 7, between 10:30am and 11am.

EXHIBIT A: TRAIL NETWORK USER COUNTS RESULTS

Trail Network User Counts Results



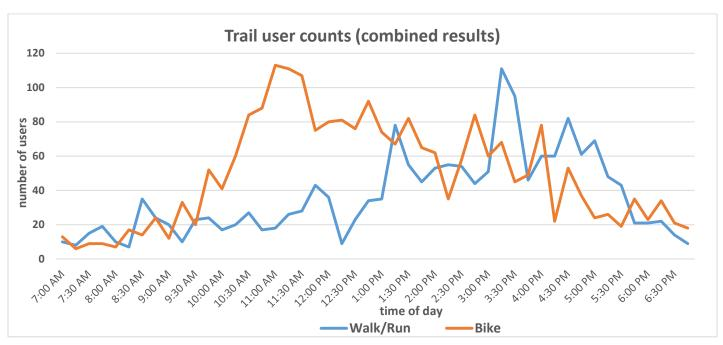
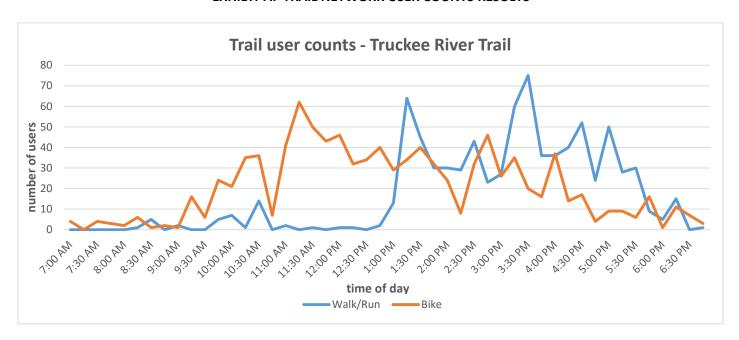


EXHIBIT A: TRAIL NETWORK USER COUNTS RESULTS



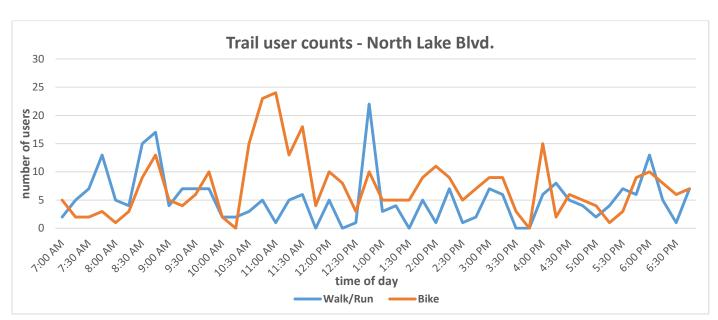
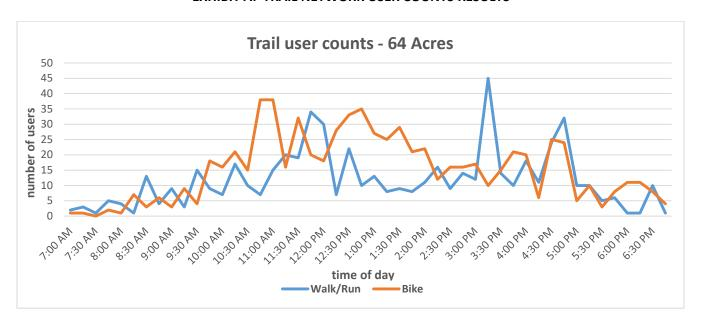


EXHIBIT A: TRAIL NETWORK USER COUNTS RESULTS



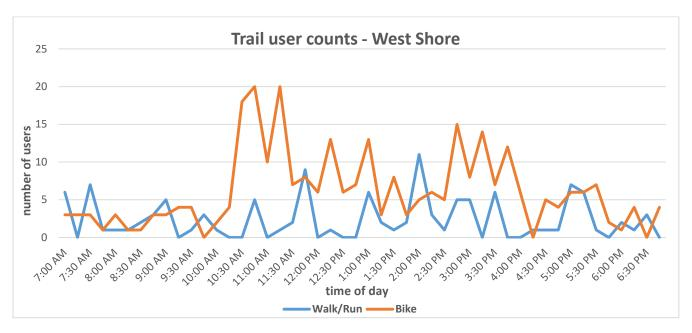


EXHIBIT B: TRAIL NETWORK SURVEY RESULTS

Trail Network Survey Results

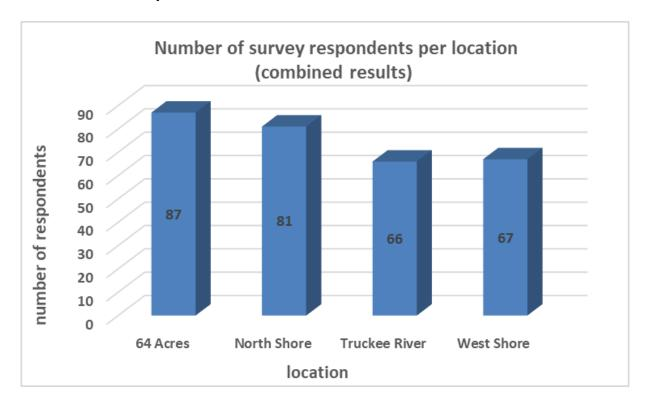
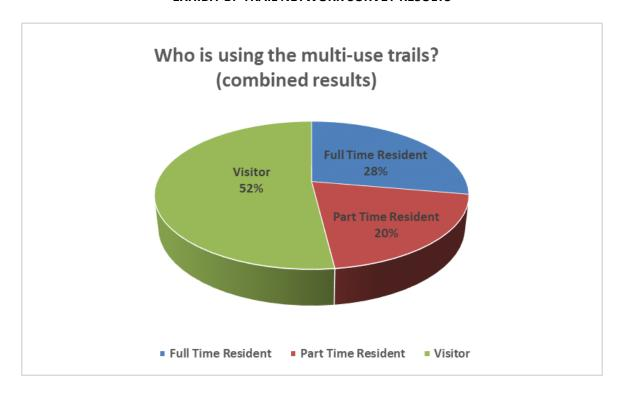




EXHIBIT B: TRAIL NETWORK SURVEY RESULTS



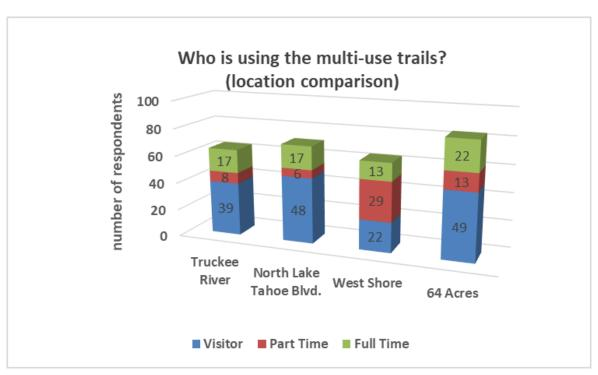
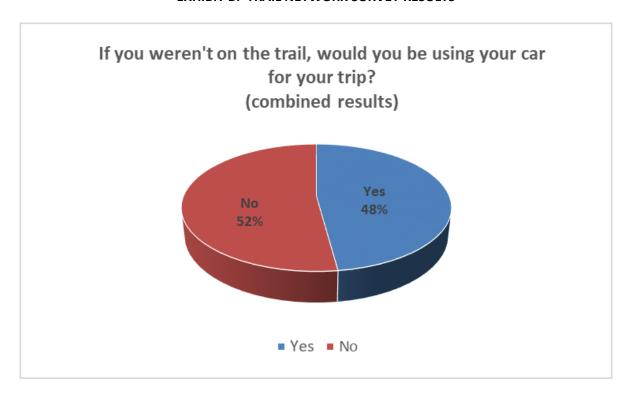


EXHIBIT B: TRAIL NETWORK SURVEY RESULTS



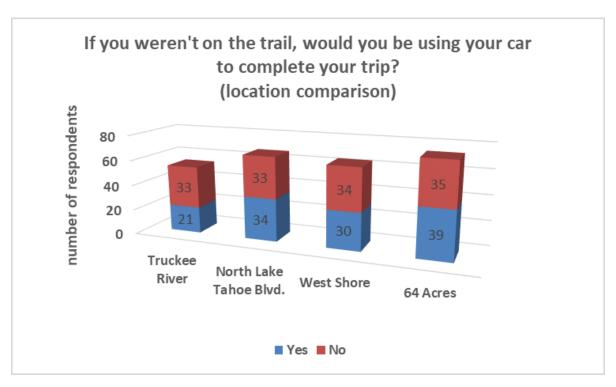


EXHIBIT B: TRAIL NETWORK SURVEY RESULTS



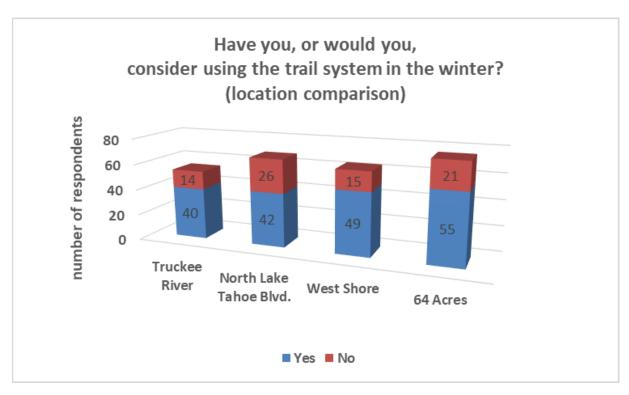
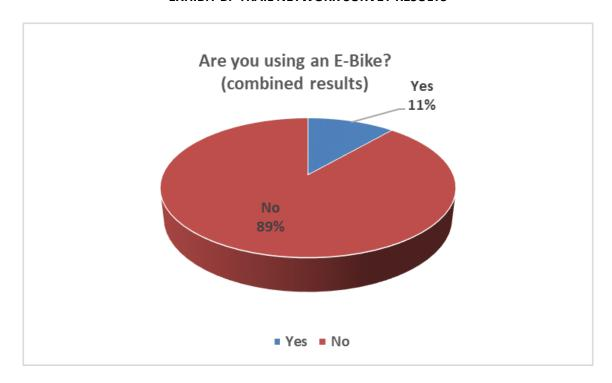


EXHIBIT B: TRAIL NETWORK SURVEY RESULTS



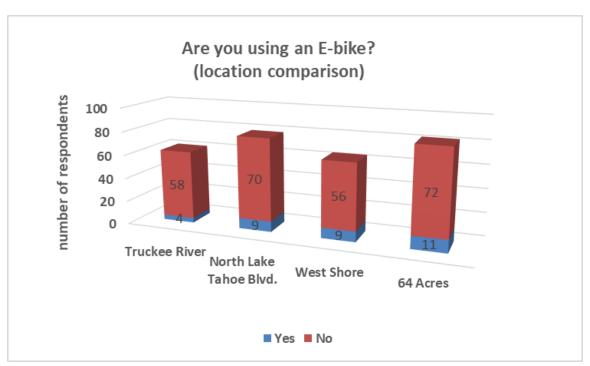


EXHIBIT C: EXAMPLE SURVEY

2019 TCPUD Multi-Use Trail Survey

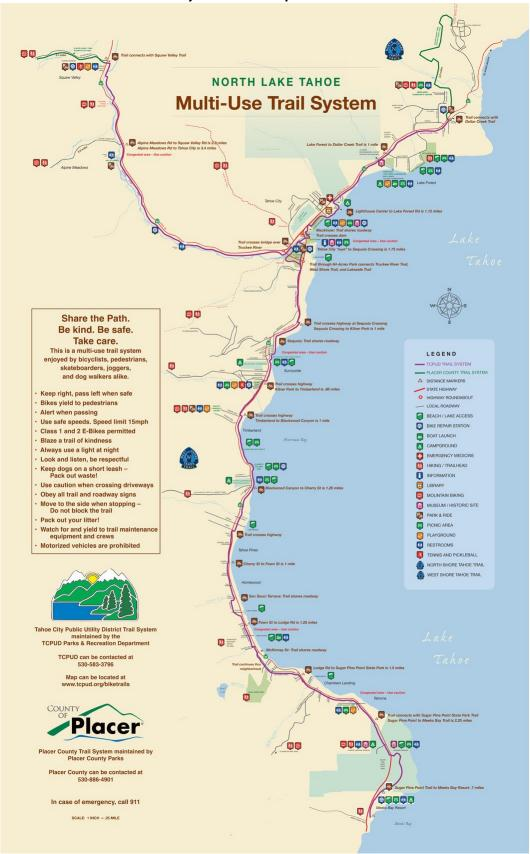
1. Date? [] 8/7/19 [] 8/8/19				
2. Time?				
[] 7-7:59am [] 8-8:59a	am [] 9-9:59ar	n []10-10:59am	[] 11-11:59am	[] 12-12:59pm
			[] 5-5:59pm	•
3. Survey Location?			51,00	
[] Hwy 28/N. Lake Blvd	[] Truckee Ri	ver []64 Ac	res [] West Shor	e/Homewood
4. Are you a full time reside [] Full time [] Part time		dent or visitor?		
5. Where do you live or v [] Squaw Valley [] Alpine Meadows [] Tahoe City/Lake Forest/D [] West Shore to Emerald B [] East of Dollar Hill thru Kir [] Incline Village [] Truckee (Martis, Lahonta [] Truckee (Donner Lake, Gi [] South Shore [] Reno [] Day Trip from outside are	Dollar Point Dollar Point Day (Sunnyside, Ho Days Beach (Old Cou Days Beach (Old Cou Days Beach (Old Cou Days Beach (Old Court of	mewood, Tahoma, unty, Cedar Flat, Ca	rnelian Bay, Tahoe Vi	sta, Crystal Bay)
6. If you drove to the trail, [] Safety concerns [] N			[] To limit the distand	ce of outing
7. Are you using an electric [] Yes [] No		-		
• /a. If yes to question [] Yes [] N		the maximum spe	ed limit is 15 mph on	tne trails?
8. What is your primary act	ivity on these trai	ls? (check all that a	apply)	
[] Walking	[] Bik	king	[] Rollerblad	ing/Skateboarding
[] Jogging/Running	[] Wa	alking Pet	[] Other	
9. How are you using the tr	ail today? (check	all that apply)		
[] Access to Activities	• •		nent/School (Transpo	rtation)
[] Shopping/Errands/Dining		creation/Sightseeir		
10. If you weren't on the tr	ail today, would y	ou be using a car t	o complete your trip	?
[] Yes [] No				
11. How much do the trails [] Not at all [] S	affect your enjoy Somewhat	ment of North Lak	e Tahoe?	

EXHIBIT C: EXAMPLE SURVEY

12. How many people are in your group (on multi-use trail) today? [] 1 [] 2 [] 3 [] 4 [] 5 [] More than 5									
13. Please rate the trail based on the following factor	Poor	Average	Good	Excellent	N/A				
Cleanliness & Quality	[]	[]	[]	[]	[]				
Surface Conditions	[]	[]	[]	[]	[]				
Signage	[]	[]	[]	[]	[]				
Access	[]	[]	[]	[]	[]				
Trail Congestion (high congestion = poor)	[]	[]	[]	[]	[]				
Users Generally Following Rules	[]	[]	[]	[]	[]				
Trail Crossings	[]	[]	[]	[]	[]				
Overall Experience	[]	[]	[]	[]	[]				
14. The Trail Code of Conduct includes the following rules. For each, do you feel people generally follow them on the TCPUD multi-use trails? Keep right, pass on left when safe. [] All the time [] Most the time [] Some of the time [] Rarely [] Never Blaze a trail of kindness.									

Thank You!

2019 TCPUD Multi-use Trail System Map



2019 TCPUD Multi-use Trail System Code of Conduct

